Development, maintenance and role of riparian vegetation in the river landscape

ERIC TABACCHI

Centre d'Ecologie des Systemes Aquatiques Continentaux, UMR C5576, 29, rue Jeanne Marvig, 31055 Cedex 04, France

DAVID L. CORRELL Smithsonian Environmental Research Center, PO Box 28, Edgewater, MD 21037, U.S.A.

RICHARD HAUER

Flathead Lake Biological Station, University of Montana, Polson, MO 59860, U.S.A.

GILLES PINAY UMR 6553 ECOBIO, Université de Rennes I, Campus de Beaulieu, Batiment 14, 35042 Rennes Cedex, France

A N N E - M A R I E P L A N T Y - T A B A C C H I Centre d'Ecologie des Systemes Aquatiques Continentaux, UMR C5576, 29, rue Jeanne Marvig, 31055 Cedex 04, France

ROBERT C. WISSMAR College of Ocean and Fisheries Sciences, University of Washington, PO Box 357980, Seattle, WA 98195, U.S.A.

SUMMARY

1. Riparian structure and function were considered from a longitudinal perspective in order to identify multiscale couplings with adjacent ecosystems and to identify research needs.

We characterized functional zones (with respect to vegetation development in association with various biogeochemical processes) within geomorphological settings using a delineation based upon erosional, transitional and depositional properties.
 Vegetation dynamics within the riparian corridor are clearly influenced substantially by hydrological disturbance regimes. In turn, we suggest that vegetation productivity and diversity may widely influence riverine biogeochemical processes, especially as related to the consequences of changing redox conditions occurring from upstream to downstream.

4. However, surface and groundwater linkages are the predominant controls of landscape connectivity within riparian systems.

5. The importance of riparian zones as sources and sinks of matter and energy was examined in context of structural and functional attributes, such as sequestering or cycling of nutrients in sediments, retention of water in vegetation, and retention, diffusion or dispersal of biota.

6. The consequences of interactions between different communities (e.g. animals and plants, micro-organisms and plants) on biogeochemical processes are notably in need of research, especially with respect to control of landscape features. Multiscale approaches, coupling regional and local factors in all three spatial dimensions, are needed in order

E-mail: tabacchi@cesac.cemes.fr

^{© 1998} Blackwell Science Ltd

to understand more synthetically and to model biogeochemical and community processes within the river-riparian-upland landscape of catchments. *Keywords* riparian zone, plant ecology, rivers, streams, ecosystems, groundwater

Introduction

Geomorphology as a template

For the last two decades tremendous research activity has focused on the role of riparian vegetation as a source of energy and matter for the aquatic ecosystem (Hynes, 1975; Décamps, 1984; Naiman & Décamps, 1997). The ability of riparian vegetation to control and recycle allochthonous inputs from the upland drainage basin and the river itself is a fundamental aspect of river ecology (Brinson et al., 1984; Schlosser & Karr, 1981; Peterjohn & Correll, 1984). The role of stream functioning on vegetation has most often been studied with respect to the physical injury that hydrological disturbance causes to riparian woodlands and plant communities at a local scale. Very few studies have been devoted to the consequences of the riparian vegetation on the system functioning at broader scales (i.e. the entire river corridor or drainage basin). Until recently, the role of riparian vegetation for upland systems (and, conversely, of upland systems for riparian vegetation), has received little attention.

We assume that the myriad of factors controlling the health and functioning of stream ecosystems can be grouped into two categories, internal (or endogenous to the riparian system) and external (or exogenous, involving adjacent systems linked to the riparian ecotone). Hence, we can delimit them spatially in order to consider the relationship of the riparian vegetation to the stream and the stream to the riparian vegetation. We also assume that since every type of river system has its own character (e.g. geological and climatic traits), so does its geomorphological structure, and hence the reciprocal control between hydrology and vegetation may be analysed overall from a geomorphological template. It is clear, however, that such a template can not substitute for a particular system-specific study explaining streamvegetation relationships, particularly if regional constraints on streams (e.g. desert climate) are strong (Malanson, 1993; Naiman & Décamps, 1997). Moreover, the importance of the character of a given river system for the relationship between stream and riparian vegetation should increase following alteration of the natural regime by human activities (Poff *et al.*, 1997). Our view of the problem is landscape oriented, assuming that spatial structures interplay with ecological processes at different scales (i.e. from the drainage basin to the microhabitat scale), including the complex interactions between surface and subsurface compartments.

Since the River Continuum Concept (Vannote et al., 1980) and the Nutrient Spiralling Concept (Webster, 1975; Minshall et al., 1983; Newbold et al., 1981), riparian zones have been fully integrated as major compartments for stream ecosystem functioning. Hence, river systems and their accompanying riparian zones can be viewed as open ecosystems dynamically linked longitudinally, laterally and vertically by hydrological and geomorphic processes occurring within a temporal hierarchy (Ward, 1989). These hydrological and geomorphic processes act as primary ecosystem drivers, whereas chemical and biological factors act as secondary response variables. This should not be interpreted as suggesting that chemical or biological factors do not affect river and riparian structures or processes, but rather that hydrogeomorphic variables establish the physical template and provide constraints under which chemical and biological processes must operate. This view is consistent with the current concept of the interface between the riparian and the stream channel, in which valley floor landforms and associated riparian vegetation form a mosaic of bio-physical habitats across and beneath the surface of the floodplain (Stanford & Ward, 1988, 1993; Gregory et al., 1991). Geomorphic factors may be internal (soil physics and chemistry, slope within the riparian zone) or external (catchment area and gradient, soil mineralogy and texture, bedrock type and depth, volume and composition of groundwater inputs, channel morphology). Catchment area and gradient are major determinants of the volume and kinetics of external inputs to riparian zones. Soil mineralogy is a very important determinant of the chemical composition of external imputes, whereas soil texture to a large extent determines the relative proportions of surface water and groundwater inputs. The characteristics of the

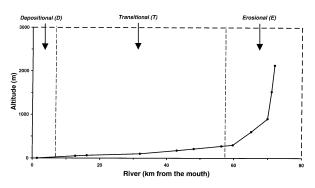


Fig. 1 Delineation of Erosional, Transitional and Depositional (ETD) provinces along the longitudinal profile of a stream.

surface soil control water movement and retention and, secondarily, control the main water supply for riparian plant and animal communities. This is particularly important during dry periods when river and groundwater levels are low. Therefore, our approach to this analysis, like most of the contemporary ecological theory of rivers and streams, is based on a geomorphic, longitudinal delineation of the stream ecosystem. This delineation also includes explicitly the transverse zonation of the riparian ecotone based on similar patterns and processes, but expressed at a different spatial scale.

The aim of this paper is to give some insight to the development, maintenance and the role of riparian vegetation in the riverine landscape. We emphasize a 'riparian vegetation approach' wherein surface and groundwater controls are considered in context of stream ecosytem ecology from local (internal) to catchment (regional) spatial scales.

Geomorphological settings: pattern and scale

Erosional, transitional, and depositional (ETD) provinces

Stream channel and floodplain morphology are governed by the volume and timing of discharge, the volume, timing and character of sediment delivery and transport, and the large-scale geological history and geomorphology of the drainage basin. The size of the stream channel is largely determined by floodpeak flows, particularly those that affect sediment erosion and transport. Rosgen (1994) suggested that bankfull flows with a recurrence interval of ≈ 1.5 –2.5 years are largely responsible for channel formation. However, Calow & Petts (1992) maintained that no consistent correlation between flood frequency and channel formation could be universally demonstrated across biotopes. Rather, channel morphology is shaped by the interaction between stream power (i.e. erosive capacity) and the grain size of the bed material. For example, channels and associated floodplains of large, low gradient rivers may be shaped by frequently recurring flows, while small headwaters with a cobble/gravel substratum may see major reshaping of the channel only during infrequent, extreme events.

Studies of alluvial channels and the type, supply and dominant textures of sediments demonstrate predictable relationships in form and structure (Leopold et al., 1964; Shelby, 1985; Swanson et al., 1988; Church, 1992). Furthermore, fluvial processes acting on geomorphic surfaces create physical patterns that are reflected in spatial and temporal development of riparian plant communities as well as in the soil nutrient cycling. Indeed, it is reasonable to assume that soil grain size affects the rates of microbiological processes involved in the nitrogen cycle through the effect of grain size on water holding capacity. For instance Pinay et al. (1995) found that in situ denitrification rates measured in loamy riparian forest soils were three times greater than those measured in the sandy soils. These fluvial processes are significantly affected by drainage basin gradient, bed-material grain size, characteristics of stream discharge, and the volume of stored alluvium.

The major physical factors of river catchments that influence the development of riparian corridors are the bedrock geology, geomorphic features (e.g. surface landforms such as erosional features, and deposits created by fluvial, landslide and wind storm events), soil character, climate, and hydrological regimes. These physical factors operate in three large geomorphic provinces of a river catchment: the erosional (E), transitional (T) and depositional (D) provinces (Sullivan *et al.*, 1987).

The erosional province (E) begins in the steep headwaters then proceeds downstream to the transitional province (T, Fig. 1). It corresponds to the most upstream reach in most cases. This province is characterized by a high gradient channel (>4%) that is structurally controlled (constrained) by a V-shaped valley which permits only minor shifting (lateral adjustment). The increase in kinetic energy through channel constriction or accelerated run-off creates a

Geomorphic structure	Geomorphic function	Temporal scale (years)	Spatial scale (m)
River basin network	Water and sediment transfer	$10^{1}-10^{6}$	> 10 ⁴
Valley floor	Water and sediment storage	$10^2 - 10^4$	$10^{3}-10^{4}$
Floodplain	Water and sediment storage	$10^{1}-10^{3}$	$10^2 - 10^3$
Riparian corridor	Water and sediment storage, wildlife habitat	$10^{0} - 10^{3}$	$10^{1}-10^{2}$
Channel meander	Water and sediment transfer+storage	$10^1 - 10^2$	$10^{1}-10^{2}$
Pools and riffles	Water and sediment transfer+storage	$10^{1} - 10^{2}$	$10^{1}-10^{2}$
Depositional bars	Sediment transfer	$10^{0} - 10^{2}$	$10^{0} - 10^{2}$
Dunes and ripples	Water and sediment storage	<1	<1
Particles	Erosion product	< 10	$1 - 10^2$

Table 1 Spatial and temporal scales associated with a river catchment. Modified from Wissmar (1998) and Sear (1994).

greater ability to transport bedload of a variety of substratum particle sizes. These physical conditions usually limit the spatial development of the riparian corridor.

The transitional province (T) occurs in the river valley and is characterized by a channel gradient commonly ranging from 1 to 4% and with enough kinetic energy for considerable transport of suspended sediments of small size (approximately 0.2-250 mm diameter). It corresponds generally to the middle course of a river. The channel is generally more stable than in the E province and exhibits slow rates of meandering as well as having multiple channels with islands. These physical conditions, coupled with longer residence times of surface and subsurface waters, often permit the establishment of a wide riparian corridor. Complex spatial heterogeneity is expected in this province, and diverse plant assemblages develop there in response to habitat diversity.

The deposition province (D), downstream from the transitional province, has a channel that is low gradient (>1%), unconstrained and shallow. It visually corresponds to lower courses of streams. The channel is commonly unstable or braided and exhibits a high rate of deposition of fine sediments (<0.2 mm diameter). The riparian corridor here is often fragmented or dispersed.

However, it must be kept in mind that channel type, slope and length throughout the river continuum is predominately influenced by terrestrial factors, such as bedrock formations and geomorphic changes relating to soil character, hillslope gradient and area and land use history. Climate and associated meteorology and the location and size of tributaries within the drainage network are also important in channel form and function.

Spatial and temporal scales

Viewing the catchment as a hierarchy of cross-scale dynamics can expand the landscape perspective of riparian corridors and their river catchments. The hierarchy of scales describes structures (e.g. landforms) and processes (e.g. natural disturbance regimes) that influence the development of riparian ecosystems and interactions between channel and upland components of the catchment (Wissmar, 1998). The largest temporal and spatial scale includes the river catchment (10-10 years, km) and the smallest is the particle scale (<10 years, $> 10^{-8}$ m²) (Table 1). The scales within the river catchment include valley and channel reaches which in turn contain smaller sized riparian and channel habitats. Riparian, channel and floodplain habitats lie within river and tributary valleys whose channel widths range from being narrow (constrained) to wide (unconstrained reaches) depending on the bedrock geology and geomorphological features. Changes in these physical features, and the structure and function of the riparian system, commonly depend on hydrological regimes, sediment routing dynamics, natural disturbances (e.g. tectonic events, floods and fires) and anthropogenic modifications.

The effects of environmental factors on vegetation across riparian landscapes may differ in relation to scale. For example, floods of frequent recurrence may be viewed as moderate events at the scale of pioneer vegetation patches on sandbars; whereas, at the scale of the riparian corridor, these floods may significantly influence development of mid-term vegetation (Tabacchi, 1992; Auble *et al.*, 1994).

Both the riparian and channel areas can contain a wide variety of wildlife and aquatic habitats (e.g. forest canopies, floodplain ponds, side channels, pools and riffles). The scale of these habitats and their diversity can be controlled by local factors such as channel geometry, discharge and edaphic conditions. Subsurface flow systems and habitats, or hyporheic zones (Stanford & Ward, 1988), also can form important components at both the reach and local scale, depending on influences of the geomorphology and bedrock formations. The smallest scale, which exists within local habitats, includes the boundary layer between water and substratum, fine particles and individual organisms.

Disturbance events and the development of riparian corridors

Studies of the environmental history of river catchments can be used to define different spatial and temporal scales. A common research method is to develop a chronology that describes the history of climatic change and other natural disturbance events. Such a chronology provides a perspective on how various types of disturbance operate over different temporal and spatial scales in the landscape. Retrospective studies also provide essential knowledge for predicting how interactions between natural disturbance events and human modifications cause longterm cumulative effects in both aquatic and terrestrial ecosystems (Wissmar & Beschta, in press).

Examples of natural disturbances in recent times (0-6000 BP) include floods, avalanches, debris flows in channels, fire, wind, glacial activity, tectonic and volcanic events. The frequencies of large-sized natural fires and floods are of considerable interest because they recur on a decadal basis (Wissmar & Swanson, 1990; Covington et al., 1994). The frequencies of large-sized natural fires and floods can also overlap with the frequencies of tectonic disturbances (Wissmar et al., 1982; Wissmar & Swanson, 1990). All these disturbances act to reshape earth surface landforms, riparian and channel features. The flood events, along with the accompanying erosion and deposition of materials, also contribute to the formation of different riverine habitats (Benda et al., 1992).

Several studies of riparian ecosystems point to the importance of the frequency of natural disturbances and biological processes in influencing successional stages of riparian ecosystems (Wissmar & Swanson, 1990; Gregory *et al.*, 1991; Auble *et al.*, 1994). In riparian forests along mountain streams, where disturbances can be chronic and frequent (e.g. beavers constructing dams on streams, flash floods), the succession of forest patches may by interrupted by events that occur periodically on a year to several decades time scale, maintaining a young succession stage of the forest community. In such cases, the stand initiation and exclusion stages during recovery tend to be continually reset by disturbance (Fig. 2).

Where disturbances are less frequent (e.g. large flood events and wind storms with 100-year recurrence periods), such as in riparian areas of lowlands rivers with unconstrained channels, the succession might have the opportunity to proceed beyond the stand initiation and understory exclusion stages and persist as understory reinitiation and old growth stages. Predictive tools for these successional changes could have considerable significance to the design of long-term restoration plans. Long-term data sets on the temporal regime of disturbance permits objectives to be based on the expected recovery time or system resilience (Wissmar, 1998), providing a basis for assessing how and when human actions might interact with these processes.

Hydrological controls

An adequate understanding of the hydrology of a riparian zone is fundamental to the understanding of the riparian zone dynamics (Brinson, 1990; Ward & Stanford, 1995). All components of the hydrological cycle in a catchment (i.e precipitation, runoff and evapotransiration) exert an important control on the riparian (Correll & Weller, 1989). Evapotranspiration is, in turn, governed primarily by such factors as vegetation, humidity, temperature, wind and sunlight. Thus, to some extent the riparian vegetation has a feedback effect on the hydrological cycle. Water yield (runoff) of the catchment equals precipitation minus evapotranspiration minus infiltration to disconnected, deep Depending upon the situation, some aquifers. runoff proceed upslope will directly into the riparian zone. Channel waters may enter the

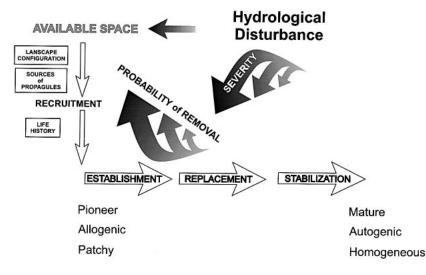


Fig. 2 General scheme of plant succession in the riparian zone. Hydrological disturbance creates space available for recruitment of new individuals or species. The recruitment phase depends on the landscape configuration and on the proximity (or accessibility) of a source of propagules. Life history controls the establishment phase, where pioneer species dominate following allogenic processes in patchy environments. At the opposite end, the stabilization of the succession tends to produce mature stands following autogenic changes in homogeneous environments. According to disturbance frequency, size and severity, the replacement phase is highly conditioned by the removal probability, which creates available space and locally re-initializes the succession.

riparian zone via interstitial flow paths or via surface flooding, depending upon substratum characteristics and stream discharge. Water flux through the riparian zone equals precipitation plus surface and groundwater inputs minus evapotranspiration minus infiltration to deeper layers.

Riparian corridors and landscape connectivity

The high level of connectivity recognized in the riparian corridor mainly results from their location at the interface between the stream and its valley (Hynes, 1975; Naiman *et al.*, 1988). This lateral linkage is increased at the regional scale by the river network within the drainage basin (Forman & Godron, 1986; Malanson, 1993) and at the local scale by the mosaic structure of both geomorphology and vegetation (Kalliola & Puhakka, 1988).

The riparian corridor can be viewed as a major vector propagating matter, energy and organisms longitudinally (Tabacchi *et al.*, 1990; Saunders and Hobbs, 1991). An example of this role is given by plant–animal interactions that facilitates dispersal of both 'partners.' For example, many birds use riparian corridors as migration pathways, thereby connecting vastly different areas (Décamps *et al.*, 1987). As a result, many plants (especially Rosaceae) are dispersed by birds migrating along the riparian zone (especially Turdidae) (Van Dorp & Kalkhoven, 1988; Metzger, 1995). Plant movements

or exchanges may increase at nodes where riparian and other corridors, such as roads, railways and edgerows) intersect (Riffel & Gutzwiller, 1996).

Internal connectivity is highly dependent on the hydraulic conductivity within the corridor, but also on the complexity of surficial and subsurface structures. The importance of surficial structures for sediment, energy and propagule transport has been widely documented, although the role of vegetation in modifying this transport remains poorly understood. Little information is available on the consequences of subsurface flows on the vegetation structure and its dynamics. However, we know that abandoned channels buried by alluvium(palaeochannels) on flood plains frequently maintain exceptionally high rates of hydraulic conductivity and close affinity with surface flow. They are zones of preferential flow in the flood plain aquifer systems and thereby function as an efficient pathway for interstitial biota moving between channel, hyporheic and phreatic habitats (Stanford & Gaufin, 1974; Stanford & Ward, 1988). Likewise, nearsurface palaeochannels may enhance hydric conditions in flood plain soils and sustain hydrophilic vegetation (Bornette et al., 1994a; Bornette et al., 1994b).

On the whole, connectivity between the stream and its basin is an interrelated function of (i) the position within the altitudinal gradient (ii) the intrinsec hydraulic power of the stream and (iii) of the development and stability of the riparian zone (Fig. 3). The dynamics as well as the symmetry of

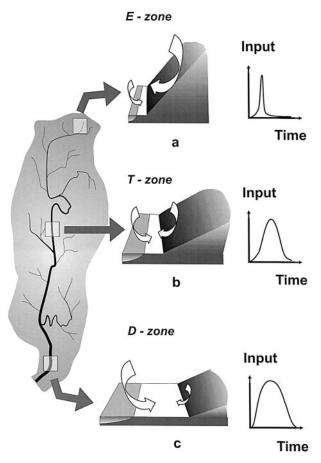


Fig.3 Variations in input dynamics (right diagrams) and relationships between the stream and its basin (arrows) within the riparian zone (white strip) in Erosional (a), Transitional (b) and Depositional (c) zones along a major stream within a fluvial basin.

the inputs (matter, energy, species) vary from upstream to downstream. In the upper zone (zone E; Fig. 3a), inputs from basin to stream dominate, with very sharp and narrow input peaks. In the middle course (zone T; Fig. 3b) influences coming both from the stream and from the basin tend to be similar in size and dynamics become more smoothed. In the lower part (zone D; Fig. 3c), most of inputs come from the stream, while external inputs from the basin are less important in size and tend to be spatially dissociated from internal inputs from the stream which dominate. The sharpness of the input profile is also reduced in zone D.

The conclusion is that biophysical connectivity associated with the riparian zone is closely related to the hydrology and geomorphology of the landscape. Moreover, the role of riparian vegetation in the

© 1998 Blackwell Science Ltd, Freshwater Biology, 40, 497-516

landscape can be viewed from three different perspectives: (i) internal biogeochemical controls on vegetation dynamics; (ii) riparian vegetation as a sink of matter and energy from adjacent systems; and (iii) riparian vegetation as a source of matter and energy for adjacent ecosystems.

Vegetation dynamics and spatial delineation

Plant succession in the riparian context

Perhaps more than any other ecosystem, river ecosystems are intimately connected to and interact with their surrounding landforms (sensu Hynes, 1975). Owing to geomorphic, hydraulic and human-induced events, the linkage between the stream and its valley is subject to frequent change. The internal structure of the riparian corridor plays a fundamental role in controlling those changes. Therefore, vegetation dynamics appears as a major actor in the control of linkages between stream and floodplain, and also between the riparian corridor and the uplands. Plant succession induces great changes in the general structure of the corridor, and therefore changes in the physical and biological properties of this structure. The successional process is essentially reset by hydrological disturbance, the intensity and frequency of which varies not only from usptream to downstream, but also from the river to the floodplain. For this reason, riparian vegetation structure has been used as an indicator of hydrological and geomorphological events (Osterkamp & Hupp, 1984; Nilsson, 1987; Hupp, 1990, 1992; Tabacchi, 1992, 1995; Gurnell, 1995).

Plant succession has been widely documented by general studies (Glenn-Lewin & van der Maarel, 1992; see also McCook's (1994) review of concepts and models). Detailed studies devoted to the role of vegetation succession in fluvial processes (Bellah & Hulbert, 1974; McBride & Strahan, 1984; Pautou & Décamps, 1985; Kalliola & Puhakka, 1988; Décamps, 1997) lead to the conclusion that frequency and duration of disturbance events (e.g. flooding) determines the probability of removal of old vegetation and establishment of new riparian plant communities. Quantifying disturbance is key to understanding the plant succession process in riparian systems. From a plant ecology perspective, Grime (1979) defines disturbance as 'the mechanism which limits the plant

biomass by causing its partial or total destruction'. From a landscape ecology perspective, Forman & Godron (1986) give a very similar definition: 'an event that causes a significant change from the normal pattern in an ecological system'. In the riparian context, however, the landscape corresponds to a permanently shifting mosaic, as defined by Whittaker & Levin (1977). So, one might wonder if a 'normal pattern' is not the heterogeneous, irregular, dynamic mosaic resulting from 'normal' hydrological disturbance. As suggested by Glenn-Lewin & van der Maarel (1992), a better approach to the concept of disturbance would lay in the response of organisms according to their use of the resources remaining after the disturbant event.

The role of disturbance in riparian plant succession

In all cases, establishment is a critical stage for succession. The importance of the initial conditions has recently been pointed out from the viewpoint of chaos theory (Ston & Ezrati, 1996). The success of the initialization of the sequence in riparian vegetation succession depends on (i) the availability of the seeds (or of other propagules) (ii) the availability of colonizable habitat (iii) the possibility of seedlings to develop enough before the next disturbance and (iv) the resilience of established populations to the next disturbance. The availability of seeds depends on the presence of genitors, although in the riparian context water flow helps the dispersal of most species (Johansson et al., 1996). However, two factors appear to be critical for a seed to germinate in proper conditions at the right site. The first one is the landscape structure that might facilitate (or not) the dispersal of the seed. The spatial pattern of the landscape may determine species access, though there have been no tests of this hypothesis. The efficiency of species dispersal is supposed to vary from one reach to another in response to the physical integrity and the mosaic structure of the corridor, as well as to the adjacent landscape structure. The second factor is the seedling period, that might coincide (or not) with the availability of appropriate habitat and resources (bare ground, sediment texture, groundwater level). Moreover, most vegetation stages, from mature, seldom flooded hardwoods to ephemeral hygrophilic vegetation, appear to be highly influenced by the interaction between river discharge and groundwater dynamics. This interaction may result from a coupling in the rise of both water levels, but usually a rise in groundwater may compensate for a lowering of surface water, or simply maintain sustainable hydric conditions for semiterrestrial vegetation (Bernhardt, 1993; Müller & Bürger, 1990). Examples of the importance of such interaction have been found in *Limosella* or *Marsilea* communities, developing rapidly in a very narrow window of time on the muddy banks of a falling river.

Although competition is the main driving force of plant succession, disturbance may often affect any successional stage in the riparian corridor. Van der Maarel (1988) defined this secondary succession as a 'regeneration succession,' in contrast to the primary succession that occurs on a recently exposed substratum. Therefore, another critical step in the process is the recovery stage that can occur with different modalities. At this point, we should consider two kinds of constraints that induce the partial or complete deletion of the riparian vegetation. The first one is stress, due to biotic (grazing, nutrient uptake) or abiotic (water and nutrient availability) factors. In some cases, the activity of large animals can significantly modify riparian vegetation (Naiman & Rodgers, 1997). Animals may also substantively affect vegetation by providing organic matter (carcasses, faeces) and effecting seed banks. The second constraint is the physical disturbance due to floods and human influence (Müller, 1997).

Fig.2 illustrates a general scheme of plant succession in the riparian context. The recently created available space is colonized by pioneer vegetation. At this stage, the recruitment of new individuals and new species depends on the habitat accessibility for the propagules (Kellman, 1970). Generally, this property is controlled by the landscape configuration and by the presence of propagule providors. Landscape configuration facilitates the access of propagules when corridor and/or edge effects are maximized. This is often the case in the riparian zone in the middle course of rivers, where the disturbance regime allows high levels of patchiness. The distance which separates the source of propagules from the colonizable habitat does not seem to be limiting at the local scale. Indeed, the spreading of most riparian species is highly facilitated by water flows. Hence, patch connectivity during permanent or temporary flooding reduces the importance of the dispersal

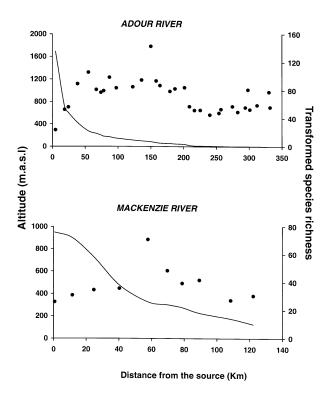


Fig. 4 Changes in species richness of the riparian plant community along two temperate streams. Top: Adour River, SW France. Bottom: MacKenzie River, Oregon, U.S.A. Altitude (left axis, line) and standardized species richness (right axis, dots) are plotted vs. the distance from the source. Modified from Planty-Tabacchi *et al.* (1996).

spectrum (Lufteinsteine, 1979) of riparian plant communities (Sauer, 1988). The corridor structure is probably strongly involved in the regional connectivity along the upstream-downstream continuum. Hence, a 'metapopulation-type' functioning of the riparian plant communities is expected, although not yet demonstrated (Hanski & Gilpin, 1997). Species life history patterns are also fundamental. For instance, in ruderal and exotic species we have found some evidence of downward and upward linkages between reaches (Planty-Tabacchi, 1993; Tabacchi, 1995; Tabacchi et al., 1996; Müller, 1997; Bureau et al., 1997). These species tend to invade naturally and artificially disturbed streamside systems. The process of invasion has been shown to occur both in the longitudinal and in the transverse dimension of the riparian system, and to be particularly sensitive to the landscape structure.

Following the establishment of species, the replacement process mainly involves competition, which may facilitate, inhibit or tolerate the invasion of new

Riparian vegetation in the landscape **505**

species. As the root and stem density increases, and the spatial heterogeneity decreases, the community becomes less and less vulnerable to low intensity disturbance. Autogenic processes predominate and community structure tends to stabilize until no higher level disturbance occurs. As suggested in Fig. 2, the probability of removal is expected to decrease from pioneer to mature stages. However, the recovery dynamics following dramatic changes is expected to be greater in young stages, except if the spatial configuration of the gaps created by disturbance enhances dispersal from propagule providors. Another fundamental actor in the recovery of riparian plant communities is the seed bank, that may remain after disturbance or even be created by the disturbance. Then, as suggested by Wissmar & Swanson (1990), the disturbance frequency becomes the main controlling factor for the recovery success of mature stages.

Community species richness and ETD delineation

Patterns of plant community structure along rivers are expected as a direct consequence of the spatial distribution of disturbance events. Many recent observations on plant species richness distribution along streams (Nilsson et al., 1989; Tabacchi et al., 1990; Tabacchi et al., 1996) support the Intermediate Disturbance Hypothesis (Connell, 1978) as the determinant of species richness and sustained biodiversity. Indeed, maximum species richness has been observed in most cases in the middle course of rivers (the T province) where intermediate hydrological disturbance occurs and, as a consequence, where maximum habitat diversity can be found '(Fig. 4). The upper reaches (the E province) usually have a lower species richness of riparian plants and this increases downstream. In the lower course (the D province) the low frequency but high duration of inundations supposedly induces a higher degree of specialization of the flora, which therefore has a lower regional species richness. The increase of specialized organisms is further enhanced in the estuary, where salinity mostly restricts riparian vegetation to halophytic species. However, those general patterns observed under temperate climates may be inconsistent in some cases. For example, drastic climates (e.g. semiarid ones, cf. Tabacchi et al., 1996) or natural physical disruptions of the geomorphic upstream/downstream continuum

can induce an irregular, non structured pattern. Climatic factors may also affect the longitudinal pattern. For instance along the Adour River in SW France, the mild climate originating from the Atlantic Ocean increased the riparian community species richness by adding native and exotic thermophilous species to the lower course (Planty-Tabacchi *et al.*, 1996). Further, human-induced disturbance (streamflow regulation, corridor fragmentation, land use) affects the longitudinal patterns of species richness through loss of habitat or through species introductions (Planty-Tabacchi, 1993).

Community composition and ETD delineation

Plant species attributes have been recognized as potential indicators of the disturbance regime (Grubb, 1977; Noble & Slatyer, 1980; McIntyre *et al.*, 1995) and of the landscape connectivity (Martin & Bouchard, 1993; Tabacchi *et al.*, 1996). The composition of riparian communities based on the life span, the morphology or the habitat/origin of the species may characterize each geomorphic province of the stream. Some plant groups clearly indicate external influences on the riparian corridor. Other groups indicate internal influences induced by endogenous processes.

Some examples of the existing relationship between ETD delineation and plant community composition can be found in the comparison of plant groups proportions (i.e. exotics, ruderals, trees, etc.) between the Adour River and the Mackenzie River (Fig. 5). Exotic species are riparian or non riparian species originating from other countries and invading riparian corridors following human activities. Those species are not expected to be specifically adapted to riparian conditions, and occur in other disturbed systems. Similarly, ruderals are species that are adapted to low stress/high disturbance environments. They usually benefit from human-induced disturbance, and widely colonize crop fields and waste grounds. However, some of them may be usual or specific inhabitants of riparian corridors. Annual species, with the shortest life-span of any plants in the riparian community, are expected to be more adapted to disturbed reaches. On the contrary, trees represent the most stable component of the community, although some of them (mainly poplars and willows) are pioneer species adapted to disturbance. Finally, we called 'externals' the species which are neither exotics nor ruderals, but which can not be included within the usual riparian flora. Those species mainly occur at the edge of the uplands and the riparian corridor, and colonize accidentally the riparian zone because of the high accessibility of available habitat for propagules (Tabacchi, 1992). As indicated by Fig. 5, exotics clearly colonize more the lower part (the D province) of both streams. The mildness of the climate in the lower valley favours the exotic species which are mainly thermophilous. However, the increase of human influence on the lower part of the basin induces fragmentation in the riparian zone and higher connectivity between riparian corridor and cultivated or urbanized ground and is the main factor responsible for the observed pattern.

Finally, one major consequence of the interaction between natural (hydrological) and human induced disturbance in riparian temperate zones is the increase of the number of endogenous and/or exogenous stress tolerant species.

Internal biogeochemical processes and riparian vegetation

Importance of redox derived processes

Many characteristics of the riparian zone, such as the species composition of the vegetation and processes such as denitrification, require that the soils be anaerobic or of low oxidation/reduction potential (Eh), at least for part of the year. The below ground processes which result in this low Eh are composed of a series of biogeochemical reactions that occur in a defined order (Billen, 1976). These reactions transfer electrons from organic matter, released from the plants, to various terminal electron acceptors. The vegetation of the riparian zone is of fundamental importance in maintaining this low Eh, since it represents the main source of organic carbon. Hence, for the riparian zone to maintain a low Eh it is therefore essential that the plants have a high primary productivity and that enough of the resulting photosynthate is released below-ground to provide enough electrons to drive these reactions at high rates. The availability of terminal electron acceptors determines which level in the series will dominate below-ground processes at any one time and place in the riparian zone.

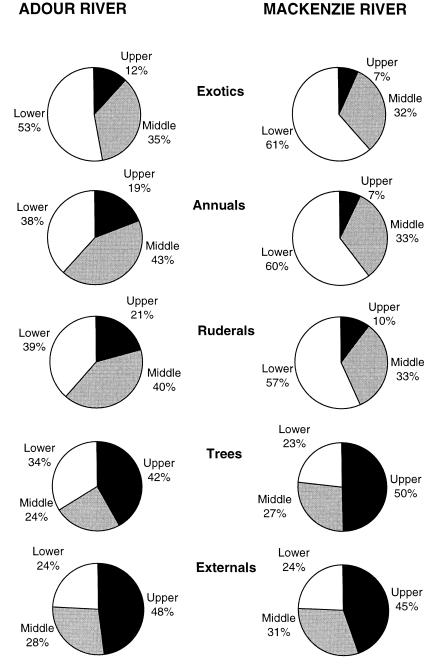


Fig. 5 Changes in plant groups proportions in riparian communities of the Adour River (left) and of the MacKenzie River (right). Each diagram shows the relative importance of each group for the E province (black) for the Middle reaches (grey, T province) and for the Lower reaches (white, D province). See text for the definition of external species.

Some of the more commonly important reactions are manganate ion reduction, denitrification, ferric iron reduction, sulphate reduction and methanogenesis. They occur in this order as a result of thermodynamic considerations. None of these reactions can proceed in the presence of molecular oxygen. Once oxygen has been consumed by processes such as respiration, and sulphfide and ammonium ion oxidation, then manganate reduc-

© 1998 Blackwell Science Ltd, Freshwater Biology, 40, 497–516

tion may proceed. Once all manganate is reduced or if none occurs at the site, then denitrification can proceed, etc. The reversibility of many of the reactions is limited by the production of volatile end products or changing pH. These factors and others produce a series of negative feedback mechanisms which tend to limit the further progress of a below-ground process (Correll & Weller, 1989).

For example, in the case of sulphate reduction, as the ratio of electron acceptor to product decreases (e.g. $SO4^{2-}/S^{2-}$), the equilibrium Eh required for the reaction to proceed declines. As the absolute concentration of sulphate declines, Eh must also decline for the reaction to proceed. As the pH rises, due to consumption of hydronium ions in the reaction, the Eh must decline for the reaction to proceed. At the same time the rates of entry of oxygen and other more easily reduced electron acceptors, such as nitrate, continue at previous rates, which will raise the Eh if sulphate reduction rates begin to slow down. Another example is denitrification. As the reaction proceeds, pH rises due to hydronium ion consumption in the reaction, and nitrate is converted to dinitrogen and nitrous oxide gases which evolve from the system, and the rate of denitrification slows while the rates of other processes, such as nitrification, may increase.

We can hypothesize that reduced conditions are more marked both in terms of spatial occurrence and intensity of reduction in riparian zones situated along larger streams (Fig. 6). In such areas, the finer sediment deposits and longer flood periods both contribute to the maintenance of reduced conditions in the floodplain soils (Pinay *et al.*, 1994). Moreover, the active hydrological processes maintain a mosaic of geomorphic areas having various sediment texture which influence soil oxido-reduction conditions and, in turn, the spatial pattern of riparian forests (Pinay *et al.*, 1995).

Nutrient cycling and productivity

Wetland productivity is mainly a function of the importance of energy and matter supplied by the drainage basin as well as the alternation of reduced and oxidized conditions of its soils and sediments. Due to their location along rivers, riparian forests receive large amounts of dissolved and particulate organic matter and nutrients from upstream. In agricultural headwaters, riparian zones are subject to large subsurface nitrate inputs from the uplands (Peterjohn & Correll, 1984), while in larger rivers, significant amounts of sediments, organic matter and nutrients are deposited during flood events (Brinson et al., 1984; Schlosser & Karr, 1981; Lowrance et al., 1986; Grubaugh & Anderson, 1989). Moreover, riparian forest soils present rapid successions of reduced and oxidized conditions which are governed by flood events, and soil grain size (Pinay *et al.*, 1995). This alternation in redox favours soil microbiological processes and increases the soil nutrient cycling and availability for plant growth (Reddy & Patrick, 1975). These large allochthonous nutrient inputs and the alternation in soil redox, sustain a high productivity in riparian forests compared to other natural ecosystems. For instance Chauvet (1989) measured up to 5 tons of dry litter per hectare in a riparian forest of the Garonne River in South-west France. Little is known about the effects of production in the herbaceous layer, although similar values of necromass have been observed. For example, *Urtica/Impatiens glandulifera* community stands produce up to 20 tons/ha (A.-M. Planty-Tabacchi and E. Tabacchi, unpublished).

Riparian vegetation as a sink of energy and matter

Sediment and nutrient trapping on the surface of the riparian zone

Riparian vegetation facilitates the removal of suspended sediment, along with its nutrient contents, from two types of surface water: (a) overland storm water entering laterally (Peterjohn & Correll, 1984; Chescheir et al., 1991; Klarer & Millie, 1989; Lowrance et al., 1988; Mitsch et al., 1979; Parsons et al., 1994) and (b) flood waters entering from the stream channel (Brunet et al., 1994; Hart et al., 1987; Hupp & Morris, 1990; Hupp et al., 1993; Johnston, 1993; Kleiss et al., 1989). In both cases, riparian vegetation plays an important role in removing and retaining particulates. Increased friction with the soil surface can cause reduced velocity and consequent sedimentation of particulates, but riparian vegetation and the layer of litter it deposits on the soil surface are much more effective at slowing the velocity of the surface waters. The fine roots of the plants, which are concentrated on or near the surface, and the microbial communities on the surfaces of the soil, litter and above ground plant organs also are able to assimilate dissolved nutrients from the surface waters (Peterjohn & Correll, 1984). In agricultural areas phosphorus is mainly exported with sediments to which it is chemically bounded. Several studies have focussed on the effectiveness of the riparian zones controlling phosphorus loss from agricultural land to the streams (Omernik et al., 1981; Peterjohn & Correll, 1984; Cooper & Gilliam, 1987)

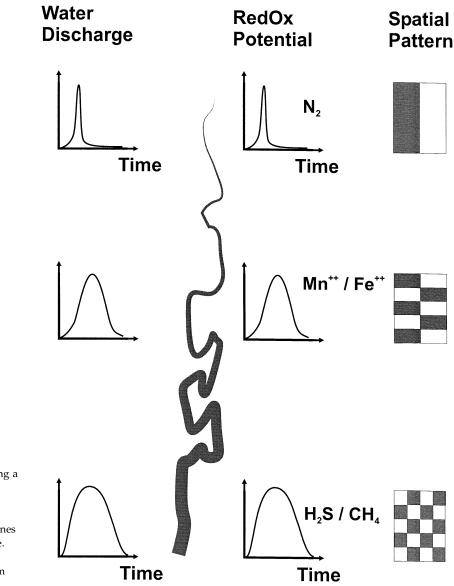


Fig. 6 Changes in redox patterns along a temperate stream. Redox dynamics parallel water inputs, which become more uniform downstream. Spatial pattern is symbolized by reduced zones in black and oxidized zones in white. This pattern becomes more heterogeneous or patchy downstream (see text).

and produced equivocal results. Hence, depending on the soil texture and the form of phosphorus taken into account, one might consider riparian forest soil either as a source or a sink of phosphorus (Fabre *et al.*, 1996).

Nitrogen trapping by the riparian zone

Over the last 15 years, research has focused on the role of riparian zones as regulators of diffuse, subsurface pollution, especially nitrogen (Peterjohn & Correll, 1984). Several studies have pointed out that nitrogen buffering in the riparian zone was due to combined effect of plant uptake and microbial denitrification (see Haycock *et al.*, 1993

© 1998 Blackwell Science Ltd, Freshwater Biology, 40, 497-516

for a review). Buffering capacity is most efficient along low order streams where the surface contact between riparian wetland and the adjacent agricultural land is maximized (Brinson, 1990). However, efficiency of riparian biota in regulating subsurface fluxes of nitrogen is often limited by the geomorphic features of the riparian zone, which determine the groundwater flow path and thus influence allochthonous nitrate availability (e.g. draining from adjacent agricultural land). Hence, the riparian zone may exist as a mosaic of hydrogeomorphic units, which can be hydrologically disconnected from each other and more or less disconnected from the upland subsurface flow.

As a result, the efficiency of a given riparian zone in regulating subsurface nitrogen fluxes cannot be a simple function of the surface area covered by riparian vegetation. Rather, nitrogen and the attenuation of other pollutants is a function of the length of the hydrological contact zone as the pollutant plume moves through the riparian zone from upland drainage areas toward the stream channel.

Riparian vegetation as a source of energy and matter

Most stream channels are partially heterotrophic ecosystems that rely on inputs of organic matter from the riparian zone and catchment for much of the energy needed to drive the stream food web (Conners & Naiman, 1984; Cuffney, 1988; Fisher & Likens, 1973; Kleiss *et al.*, 1989; Minshall, 1978; Triska *et al.*, 1982). Many studies have shown that most of the particulate organic matter and much of the dissolved organic matter derives from areas immediately adjacent to the stream channel (Sedell *et al.*, 1974; McDowell & Fisher, 1976; Winterbourn, 1976; Sidle, 1986; King *et al.*, 1987; Chauvet & Jean-Louis, 1988; Cushing, 1988; Gurtz *et al.*, 1988; Benson & Pearson, 1993; Sweeney, 1993; Triska *et al.*, 1984;).

Stream channels benefit from a steady input of woody branches and tree trunks. The resulting debris dams increase complexity in channel morphology and produce more useful habitats for stream biota (Minshall, 1978). In some cases, this effect is enhanced by secondary factors, like a high frequency of storms or the presence of beavers. The necessary woody debris originates almost entirely in the riparian zone (Webster, 1977; Sedell & Frogart, 1984; Harmon et al., 1986; Maser & Sedell, 1994; Keller & MacDonald, 1995). In some cases, woody debris can be essential for the establishment or the survival of plant and animal riparian communities. For example, Müller & Bürger (1990) have shown the importance of coarse debris and an interaction with groundwater level on the establishment of the Salici-Myricarietum community on sandbars. The importance of large woody debris has been shown to have major ecological consequences not only for the stream itself (Hering & Reich, 1997), but also for oceanic ecosystems (Maser & Sedell, 1994).

The role of riparian vegetation in controlling stream temperature and flow

Stream temperature

Riparian forests reduce solar heating of stream water by shading, especially in low order streams (Brown & Krygier, 1970). Riparian vegetation also provides cooling by evapotranspiration of soil water and shallow groundwater (Beschta, 1984; heuer et al., 1984; Sinokrot & Stefan, 1993). The evapotranspiration cooling is greatest when the vegetation is forest, since forest has the highest leaf area index and consequently the highest evapotranspiration rates. Hardwood deciduous riparian forest in temperate climates has an evapotranspiration rate up to 118 cm per year (Peterjohn & Correll, 1986). Stream temperature also may be moderated by groundwater flowing laterally into the stream as a consequence either of upwelling from deep phreatic sources or of upwelling from the hyporheic zone (Stanford, Ward & Ellis, 1994).

Stream flow

Whereas the role of riparian vegetation in controlling channel and bank stability is well documented, little is known about natural control of stream flow by riparian vegetation. Most studies concerning this topic are devoted to local scales and to vegetation dominated by grasses or sedges (Kadler, 1990). Within the channel, aquatic macrophytes may be impeded and otherwise influence flow (Madsen & Warncke, 1983; Sand-Jensen & Mebus, 1996). Pioneer vegetation on point bars may influence the flow, even outside the period of flood occurrence (Monteith, 1973). During high water and floods, riparian vegetation usually has significant effects on flow by increasing roughness. Channel separations are often mediated by woody debris. Water abstraction from the channel and/or alluvial aquifer may reduce the height of the water table, killing riparian vegetation and increasing erosion potential of the stream banks (Kondolf & Curry, 1984). Conversely, flow regulation by dams and diversions may allow encroachment of riparian vegetation into the channel which, in some cases, can cause increasing velocity and associated channel degradation (Johnson, 1994).

Linking stream, groundwater and landscape concepts to riparian plant ecology

Contemporary stream ecology is multidisciplinary and includes regional characterization of the drainage basin (Martin & Bouchard, 1993), including longitudinal, lateral and vertical analyses of the ecology of the riparian zone and its subsurface components (Stanford & Ward, 1993). Synthetic understanding of riparian plant biodiversity and processes, like competition, colonization and nutrient and water uptake, require thorough grounding in geomorphology, landscape ecology and biogeochemistry of the stream and its valley. Many, perhaps most, studies in stream ecology (sensu lato) are still devoted to studies of the various ecological compartments per se, instead of trying to take into account the interactive effects of the structures and processes from one compartment to another and at different places within the stream network.

We suggest that regional settings should be more rigorously included in freshwater ecosystem studies as input parameters. Using regional frameworks as templates allows better understanding of upland and instream controls on riparian vegetation and the influences of riparian vegetation on stream ecology. Site-specific studies of biodiversity and ecosystem processes are important and commonly performed (Schultze & Mooney, 1994; Mooney et al., 1996), but cascading effects between adjacent compartments or systems may be expected when ecological continua are examined (Forman, 1995; Mooney et al., 1996). Moreover, many of the processes examined in this paper are scale-dependent and similar analyses could lead to very different conclusions when scale is properly considered.

Anthropogenic stream regulation elicits many edaphic, biogeochemical and biological problems that are seldom considered from a total system perspective. Assessing the consequences of water abstraction on stream ecosystem functioning should be restricted to considering instream effects, but also to the dynamics and linkages of the channel and riparian compartments. For example, as noted above, riparian soils develop and are sustained by linkages and dynamics of channel flooding, sediment transport, riparian vegetation and groundwater supply or permanence, among a host of other potential controls,

© 1998 Blackwell Science Ltd, Freshwater Biology, 40, 497–516

all of which are likely to be dramatically influenced by stream regulation.

We believe that riparian vegetation can buffer pollutant loading to streams from upland sources. The evidence of riparian plant controls on stream chemistry is very sparse, however, and this subject is very clearly in need of innovative research from both localized (stream reach) and catchment perspectives, especially with respect to interactions between rooted plants, groundwater and soil microbiology and nutrient allocation.

Qualitative changes accompany quantitative changes in riparian vegetation. We focused on exotic species because they represent good case studies of such changes. As a consequence of human activities along temperate streams, as well as over entire drainage basins, exotic species tend to invade the riparian zone where they can find appropriate ecological niches. Exotic species may be expected to change the plant patch dynamics and associated biogeochemical cycling of ecotones such as riparian zones (Forman, 1995). Moreover, riparian and channel corridors are efficient vectors for spreading of many exotic plants and probably accelerate regional changes. Vegetation changes may stimulate other biota in other unexpected ways (e.g. by providing habitats that were not present before exotic plants established). Finally, a better understanding of control of riparian vegetation by animals is needed, such as large herbivore influences on the riparian corridor (see Naiman & Rodgers, 1997).

The perspective in this paper is clearly ecosystem and landscape oriented. This does not mean that other approaches are not useful or appropriate. Our main point is that a spatially explicit theory explaining the occurrence and abundance of riparian vegetation remains elusive and is one of the great challenges for sustaining the integrity of stream ecosystems worldwide (*sensu* Meyer & Swank, 1996). We believe this challenge requires a synthetic view of the biophysical linkages between instream, groundwater and terrestrial components of the riparian corridor in a regional landscape (catchment) context.

Acknowledgments

The authors especially thank The Limnological Research Centre EAWAG for providing the ideal environment for the workshop, as well as Tom Gonser

and Jack Stanford for the organization. This paper has been greatly improved by helpful preliminary discussions with Armin Perter and Peter Uhlmann from EAWAG, Kastanienbaum. Eric Tabacchi thanks Henri Décamps for having provided the opportunity to participate in the workshop.

References

- Auble G.T. Friedman J.M. & Scott M.L. (1994) Relating riparian vegetation to present and future streamflows. *Ecological Applications*, 4, 544–554.
- Bellah R.G. & Hulbert L.C. (1974) Forest succession on the Republican River in Clay County, Kansas. Southwestern Naturalist, 19, 155–166.
- Benda L., Beuchie T.J., Wissmar R.C. & Johnson A. (1992) Morphology and evolution of Salmonid habitats in a recently deglaciated river basin, Washington, USA. *Canadian Journal of Fisheries and Aquatic Sciences*, 49, 1246–1256.
- Benson L.J. & Pearson R.G. (1993) Litter inputs to a tropical Australian rainforest stream. *Australian Journal of Ecology*, **18**, 377–383.
- Bernhardt K.G. (1993) Untersuchungen zur besiedlung und dynamik der vegetation von sand- und schlickpionierstandorten. *Dissertationes Botanicae*, 202. J. & Cramer, eds. Berlin, 223 pp.
- Beschta R.L. (1984) TEM84: a computer model for predicting stream temperatures resulting from the management of streamside vegetation. *Report WSDG-AD-00009, USDA Forest Service* Watershed Systems Development Group, Fort Collins, CO, 76 pp.
- Billen G. (1976) The dependence of the various kinds of microbial metabolism on the redox state of the medium. *Biogeochemistry of Estuarine Sediments*, UN-ESCO, Paris, France, pp. 254–326.
- Bornette G., Amoros C. & Chessel D. (1994a) Effect of allogenic processes on successional rates in former river channels. *Journal of Vegetation Science*, **5**, 237–246.
- Bornette G., Amoros C. & Collilieux G. (1994b) Role of seepage supply in aquatic vegetation dynamics in former river channels: prediction testing using a hydroelectric construction. *Environmental Management*, 18, 223–234.
- Brinson M.M. (1990) Riverine forests. In: *Ecosystems of the World 15. Forested Wetlands* (eds A. E. Lugo, M. Brinson & S Brown), pp. 87–141. Elsevier, Amsterdam
- Brinson M.M., Bradshaw H.D. & Kane E.S. (1984) Nitrogen cycling and assimilative capacity of an alluvial flood plain swamp. *Journal of Applied Ecology*, 21, 1041–1057.

- Brown G.W. & Krygier J.T. (1970) Effects of clear-cutting on stream temperature. *Water Resources Research*, 6, 1133–1139.
- Brunet R.C., Pinay G., Gazelle F. & Roques L. (1994) Role of the floodplain and riparian zone in suspended matter and nitrogen retention in the Adour River, South-West France. *Regulated Rivers: Research and Management*, 9, 55–63.
- Bureau F., Guenat C., Thomas C. & Védi J.C. (1997) Human impacts on alluvial floodplain stretches: effects on soils and soil-vegetation relations. *Archiv für Hydrobiologie, Supplementband* 101, *Large Rivers*, 9, 367–381.
- Calow P. & Petts G.E., eds. (1992) *The Rivers Handbook: Hydrological and Ecological Principles, Vol. 1,* Blackwell, Oxford.
- Chauvet E. (1989) Production, flux et décomposition des litières en milieu alluvial. Dynamique et rôle des hyphomycètes aquatiques dans le processus de décomposition. PhD Thesis, Université Paul Sabatier, Toulouse III, France, pp. 243.
- Chauvet E. & Jean-Louis A.M. (1988) Production de litière de la ripisylve de la Garonne et apport au fleuve. *Acta Oecologia, Oecologia Generalis*, **9**, 265–279.
- Chescheir C.M., Gilliam J.W., Skaggs R.W. & Broadhead R.G. (1991) Nutrient and sediment removal in forested wetlands receiving pumped agricultural drainage water. *Wetlands*, **11**, 87–103.
- Church M. (1992) Channel Morphology and Typology. *The Rivers Handbook: Hydrological and Ecological Principles* (eds P. Calow & G. E. Petts), Vol. 1, pp. 126–143. Blackwell, Oxford.
- Connell J.H. (1978) Diversity in tropical rain forests and coral reefs. *Science*, **199**, 1302–1310.
- Conners M.E. & Naiman R.J. (1984) Particulate allochthonous inputs: relationships with stream size in an undisturbed watershed. *Canadian Journal of Fisheries and Aquatic Sciences*, **41**, 1473–1488.
- Cooper J.R. & Gilliam J.W. (1987) Phosphorus redistribution from cultivated fields into riparian areas. *Soil Science Society of America Journal*, **51**, 1600–1604.
- Correll D.L. & Weller D.E. (1989) Factors limiting processes in freshwater wetlands: an agricultural primary stream riparian forest (eds Sharitz R.R. & Gibbons J.W), pp. 9–23. Freshwater Wetlands and Wildlife, USDOE, Oak Ridge, TN, USA.
- Covington W.W., Korb T.E. & Wagner M.P. (1994) Concepts of fast health. Utilitarian and ecosystem perspectives. *Journal of Forestry*, **92**, 10–15.
- Cuffney T.F. (1988) Input, movement and exchange of organic matter within a subtropical coastal blackwater river-floodplain system. *Freshwater Biology*, **19**, 305–320.

^{© 1998} Blackwell Science Ltd, Freshwater Biology, 40, 497–516

- Cushing C.E. (1988) Allochthonous detritus input to a small, cold desert spring-stream. Verhandlungen der Internationale *Vereinigung für theoretische und angewandte Limnologie*, **23**, 1107–1113.
- Décamps H. (1984) Towards a landscape ecology of river valleys. *Trends in Ecological Research for the 1980s* (eds Cooley J.H. & Golley F.B.), pp. 163–78. Plenum Press, New-York.
- Décamps H. (1997) The renewal of floodplain forests along rivers: a landscape perspective. *Verhandlungen der Internationale Vereinigung für Limnologie*, **26**, 35–59.
- Décamps H., Joachim J. & Lauga J. (1987) The importance for birds of the riparian woodlands within the alluvial corridor of the River Garonne, S.W. France. *Regulated Rivers: Research and Management*, **1**, 301–16.
- Fabre A., Pinay G. & Ruffinoni C. (1996) Seasonal changes in inorganic and organic phosphorus in the soil of a riparian forest. *Biogeochemistry*, **35**, 419–432.
- Fisher S.G. & Likens G.E. (1973) Energy flow in Bear Brook, New Hampshire: an integrative approach to stream ecosystem metabolism. *Ecological Monographs*, 43, 421–439.
- Forman R.H. (1995) Land Mosaics: The Ecology of Landscapes and Regions. Cambridge University Press, Cambridge.
- Forman R.H. & Godron M., eds. (1986) *Landscape Ecology*. J. Wiley, and Sons, New-York.
- Glenn-Lewin D.C. & van der Maarel E. (1992) Patterns and processes of vegetation dynamics. In: *Plant Succession. Theory and Prediction.* (eds D. C. Glenn-Lewin, R. K. Peet & T. T. Veblen), pp. 11–59. Chapman & Hall, Cambridge.
- Gregory S.V., Swanson F.J., McKee W.A. & Cummins K.W. (1991) An ecosystem perspective of riparian zones. *Bioscience*, 41, 540–550.
- Grime J.P. (1979) *Plant Strategies and Vegetation Processes*. John Wiley & Sons, Chichester.
- Grubaugh J.W. & Anderson R.V. (1989) Upper Mississippi River: seasonal and floodplain forest influences on organic matter transport. *Hydrobiologia*, **174**, 235–244.
- Grubb P.J. (1977) The maintenance of species richness in plant communities: the importance of the regeneration niche. *Biological Reviews*, **52**, 107–45.
- Gurnell A.M. (1995) Vegetation along river corridors: hydrogeomorphological interactions. *Changing River Channels* (eds A. M. Gurnell & G. E. Petts), pp. 237– 260. John Wiley & Sons, Chichester.
- Gurtz M.E., Marzolf G.R., Killingbeck K.T., Smith D.L. & McArthur J.V. (1988) Hydrologic and riparian influences on the import and storage of coarse particulate organic matter in a prairie stream. *Canadian Journal of Fisheries and Aquatic Sciences*, **45**, 655–665.
- © 1998 Blackwell Science Ltd, Freshwater Biology, 40, 497–516

- Hanski I. & Gilpin M.E. (1997) *Metapopulation Biology. Ecology, Genetics and Evolution.* Academic Press, San Diego, U.S.A.
- Harmon M.E., Franklin J.F., Swanson F.J., Sollins P., Gregory S.V. & Lattin J.D. & Anderson N.H. (1986) Ecology of coarse woody debris in temperate ecosystems. *Advances in Ecological Research*, 5, 133–302.
- Hart B.T., Ottaway E.M. & Noller B.N. (1987) Magela Creek system, northern Australia. II. Material budget for the floodplain. *Australian Journal of Marine and Freshwater Research*, 38, 861–876.
- Haycock N.E., Pinay G. & Walker C. (1993) Nitrogen retention in river corridors: European perspectives. *Ambio*, **22**, 340–346.
- Hering D. & Reich M. (1997) Bedeutung von Totholtz für Morphologie, Besiedlung und Renaturierung mitteleuropäischer Flieβgewässer. *Natur und Landschaft*, **72**, 383–389.
- Holling C.S. (1992) Cross-scale morphology, geometry and dynamics of ecosystems. *Ecological Monographs*, 62, 447–502.
- Hupp C.R. (1990) Vegetation patterns in relation to basin hydrogeomorphology. *Vegetation and Erosion* (ed. J. B. Thornes), pp. 217–237. J. Wiley & Sons, Chichester
- Hupp C.R. (1992) Riparian vegetation recovery patterns following stream channelization: a geomorphic perspective. *Ecology*, **73**, 1209–1226.
- Hupp C.R. & Morris E.E. (1990) A dendrogeomorphic approach to measurement of sedimentation in a forested wetland, Black Swamp, Arkansas. *Wetlands*, **10**, 107–124.
- Hupp C.R., Woodside M.D. & Yanosky T.M. (1993) Sediment and trace element trapping in a forest wetland, Chickahominy River, Virginia. Wetlands, 13, 95–104.
- Hynes H.B.N. (1975) The stream and its valley. *Verhandlungen der Internationale Vereinigung für theoretische und angewandte Limnologie*, **19**, 1–15.
- Johansson M.E., Nilsson C. & Nilsson E. (1996) Do rivers function as corridors for plant dispersal? *Journal of Vegetation Science*, 7, 593–598.
- Johnson W.C. (1994) Woodland expansion in the Platte River, Nebraska: patterns and causes. *Ecological Mono*graphs, 64, 45–84.
- Johnston C.A. (1993) Material fluxes across wetland ecotones in northern landscapes. *Ecological Applications*, **3**, 424–440.
- Kadler R.H. (1990) Overland Flow in Wetlands: Vegetation Resistance.
- Kalliola R. & Puhakka M. (1988) River dynamics and vegetation mosaicism: a case study of the River Kamajohka, northernmost Finland. *Journal of Biogeography*, **15**, 703–719.

- Keller E.A. & MacDonald A. (1995) River Channel Change: The role of Large Woody Debris. *Changing River Channels* (eds A. M. Gurnell & G. E. Petts), pp. 217–236. John Wiley & Sons, Chichester.
- Kellman M.C. (1970) The influence of accessibility on the composition of vegetation. *Professional Geographer*, 22, 1–4.
- King J.M., Day J.A. & Davies B.R. (1987) Particulate organic matter in a mountain stream in the southwestern Cape, South Africa. *Hydrobiologia*, **154**, 165– 187.
- Klarer D.M. & Millie D.F. (1989) Amelioration of stormwater quality by a freshwater estuary. *Archiv für Hydrobiologie*, **116**, 375–389.
- Kleiss B.A., Morris E.E., Nix J.F. & Barko J.W. (1989) Modification of riverine water quality by an adjacent bottomland hardwood wetland. *Wetlands: Concerns and Successes* (ed. D.W. Fisk), pp. 429–438. American Water Resources Assoc., Bethesda, MD, U.S.A.
- Kondolf G.M. & Curry R.R. (1984) The role of vegetation in channel bank stability: Carmel River, California. *California Riparian Systems* (eds R. E. Warner & K. M. Hendrix), pp. 124–133. University of California Press, Berkeley and Los Angeles.
- Leopold L.B., Wolman M.G. & Miller J.P. (1964) *Fluvial Processes in Geomorphology*, W.H., Freeman, San Francisco.
- Lowrance R., McIntyre S. & Lance C. (1988) Erosion and deposition in a field/forest system estimated using Cesium-137 activity. *Journal of Soil and Water Conservation*, **43**, 195–199.
- Lowrance R., Sharpe J.K. & Sheridan J.M. (1986) Longterm sediment deposition in the riparian zone of a coastal plain watershed, *Journal of Soil and Water Conservation*, 266–271.
- Lufteinsteine H.W. (1979) The eco-sociological value of dispersal spectra of two plant communities. *Vegetatio*, 41, 61–67.
- Madsen T.V. & Warncke E. (1983) Velocities and current around and within submerged aquatic vegetation. *Archiv für Hydrobiologie*, **97**, 3889–394.
- Malanson G.P. (1993) Riparian landscapes. *Cambridge Study in Ecology*, Cambridge University Press, p. 296.
- Martin J. & Bouchard A. (1993) Riverine wetland vegetation: importance of small scale and large scale environmental variation. *Journal of Vegetation Science*, **4**, 609–620.
- Maser C. & Sedell J.R., eds. (1994) *From the Forest to the Sea*. St Lucie Press, Delray Beach, Florida.
- McBride J.R. & Strahan J. (1984) Fluvial Processes and woodland succession along Dry Creek, Sonoma County, California. *California Riparian Systems* (eds

Warner R.E. & Hendrix K.M.), pp. 110–119. University of California Press, Berkeley.

- McCook L.J. (1994) Understanding ecological community succession. Causal models and theories: a review. *Vegetatio*, **110**, 115–147.
- McIntyre S., Lavorel S. & Tremont R.O. (1995) Plant life history attributes with relationships to disturbance response in herbaceous vegetation. *Journal of Ecology*, **83**, 31–41.
- Metzger J.P. (1995) Structure du paysage et diversité des peuplements ligneux fragmentés du Rio Jacare-Pepira (Sud-Est Du Brésil). PhD Thesis, University of Toulouse III, 271 pp.
- Meyer J.L. & Swank W.T. (1996) Ecosystem management challenges ecologists. *Ecological Applications*, **6**, 738– 740.
- Minshall G.W. (1978) Autotrophy in stream ecosystems. *Bioscience*, **28**, 767–771.
- Minshall G.W., Petersen R.C. & Cummins K.W. (1983) Interbiome comparison of stream ecosystem dynamics. *Ecological Monographs*, **53**, 1–25.
- Mitsch W.J., Dorge C.L. & Wiemhoff J.R. (1979) Ecosystem dynamics and a phosphorus budget of an alluvial cypress swamp in southern Illinois. *Ecology*, **60**, 1116– 1124.
- Monteith J.L. (1973) *Principles of Environmental Physics.* Edward Arnold, London.
- Mooney H.A., Cushman J.H., Medina E., Sala O.E. & Schulze E.D. (1996) *Functional role of Biodiversity: A Global Perspective. SCOPE 35, J.* Wiley & Sons, Chichester, UK.'
- Mooney H.A., Cushman J.H., Medina E., Sala O.E. & Shultze E.D. (1996) *Functional Roles of Biodiversity. A Global Perspective. SCOPE Series, Vol. 55.* J. Wiley & Sons, Chichester, UK.
- Müller N. (1997) River dynamics and floodplain vegetation and their alteration due to human impact. *Archiv für Hydrobiologie (Suppl.* **101**), *Large Rivers*, **9**, 477–512.
- Müller N. & Bürger A. (1990) Fluβbettmorphologie und Auenvegetation des Lech im Bereich der Forchacher WildFluβlandschaft (Oberes Lechtal, Tirol). *Jb Version Schuttz Bergwelt*, **55**, 123–154.
- Naiman R. & Décamps H. (1997). The Ecology of Interfaces: Riparian Zones. Annual Review of Ecology and Systematics, 28, 621–658.
- Naiman R., Décamps H., Pastor J. & Johnston C.A. (1988) The potential importance of boundaries to fluvial ecosystems. *Journal of the North American Benthological Society*, 7, 289–306.
- Naiman R. & Rodgers K.H. (1997) Large animals and system-level characteristics in river corridors. *Bioscience*, **47**, 521–529.
- Newbold J.D., Elwood J.W., O'Neil R.V. & Van Winkle

© 1998 Blackwell Science Ltd, Freshwater Biology, 40, 497–516

⁵¹⁴ E. Tabacchi et al.

W. (1981) Measuring nutrient spiraling in streams. *Canadian Journal of Fisheries and Aquatic Sciences*, **38**, 860–863.

- Newbury R. & Gaboury M. (1993) Exploration and rehabilitation of hydraulic habitats in stream using principles of fluvial behavior. *Freshwater Biology*, **29**, 195–210.
- Nilsson C. (1987) Distribution of stream-edge vegetation along a gradient of current velocity. *Journal of Ecology*, **75**, 513–522.
- Nilsson C., Grelsson G., Johansson M. & Sperens U. (1989) Patterns of plant species richness along riverbanks. *Ecology*, **70**, 77–84.
- Noble I.R. & Slatyer R.O. (1980) The use of vital attributes to predict successional changes in plant communities subject to recurrent disturbances. *Vegetatio*, **43**, 5–21.
- Omernik J.M., Abernathy A.R. & Male L.M. (1981) Stream nutrients levels and proximity of agricultural and forest land to streams: some relationships. *Journal of Soil and Water Conservation*, **36**, 227–231.
- Osterkamp W.R. & Hupp C.R. (1984) Geomorphic and vegetative characteristics along three northern Virginia streams. *Geological Society of America Bulletin*, **95**, 1093–1101.
- Parsons J.E., Daniels R.B., Gilliam J.W. & Dillaha T.A. (1994) Reduction in sediment and chemical load in agricultural field runoff by vegetative filter strips. Report no. UNC-WWRI-94-286. Water Resources Research Institute, Raleigh, NC, USA, 45 pp.
- Pautou G. & Décamps H. (1985) Ecological interactions between alluvial forests and hydrology of the Upper Rhone. *Archiv für Hydrobiologie*, **104**, 13–37.
- Peterjohn W.T. & Correll D.L. (1984) Nutrient dynamics in an agricultural watershed: observations on the role of a riparian forest. *Ecology*, **65**, 1466–1475.
- Peterjohn W.T. & Correll D.L. (1986) The effect of riparian forest on the volume and chemical composition of baseflow in an agricultural watershed. *Watershed Research Perspectives*, (ed. D. L. Correll), pp. 244– 262. Smithsonian Press, Washington, DC
- Pinay G., Haycock N.E., Ruffinoni C. & Holmes R.M. (1994) The role of denitrification in nitrogen removal in river corridors. *Global Wetlands: Old World and New* (ed. W. J. Mitsch), pp. 107–116. Elsevier, Amsterdam.
- Pinay G., Ruffinoni C. & Fabre A. (1995) Nitrogen cycling in two riparian forest soils under different geomorphic conditions. *Biogeochemistry*, **30**, 9–29.
- Planty-Tabacchi A.M. (1993) Invasions des corridors riverains fluviaux par des espèces végétales d'origine étrangère, PhD Thesis, University of Paul Sabatier, Toulouse III, France. 177 pp.+annexes.
- Planty-Tabacchi A.M., Tabacchi E., Naiman R.J., DeFerrari C. & Décamps H. (1996) Invasibility of
- © 1998 Blackwell Science Ltd, Freshwater Biology, 40, 497-516

species-rich communities in riparian zones. *Conservation Biology*, **10**, 598–607.

- Poff N.L., Allan J.D., Bain M.B., Karr J.R., Prestegaard K.L., Richter B.D., Sparks R.E. & Stromberg J.C. (1997) The Natural Flow Regime. A paradigm for river conservation and restoration. *Bioscience*, 47, 769–784.
- Reddy K.R. & Patrick W.H. Jr (1975) Effect of alternate aerobic and anaerobic conditioned on redox potential, organic matter decomposition and nitrogen loss in a flooded soil. *Soil Biology and Biochemistry*, **7**, 87–94.
- Riffel K.S. & Gutzwiller K.J. (1996) Plant-species richness in corridor intersections: is intersection shape influential? *Landscape Ecology*, **11**, 157–168.
- Rosgen D.L. (1994) A classification of natural rivers. *Catena*, **22**, 169–199.
- Sand-Jensen K. & Mebus J.R. (1996) Fine-scale patterns of water velocity within macrophyte patches in streams. *Oikos*, **76**, 169–180.
- Sauer J.D. (1988) *Plant Migration*. University of California press.
- Schlosser I.J. & Karr J.R. (1981) Riparian vegetation and channel morphology impact on spatial patterns of water quality in agricultural watersheds. *Environmental Management*, 5, 233–243.
- Schultze E.D. & Mooney H.A., eds. (1994) *Biodiversity and Ecosystem Function*. Springer-Verlag, Berlin.
- Sear D.A. (1994). River restoration and geomorphology. Aquatic Conservation: Marine and Freshwater Ecosystems, 4, 169–177.
- Sedell J.R. & Frogart J.L. (1984) The importance of streamside forests to large rivers: the isolation of the Willamette River, Oregon, U.S.A., from the floodplain by snagging and streamside forest removal. *Vereinigung für theoretische und angewandte Limnologie*, 22, 1828–1834.
- Sedell J.R., Triska F.J., Hall J.D., Anderson N.H. & Lyford J.H. (1974) Sources and fates of organic inputs in coniferous forest streams. *Integrated Research in the Coniferous Forest Biome. Coniferous Forest Biome* (eds R. H. Waring & R. L. Edmonds), pp. 57–69. Ecosyst. Anal. Stud., US/IBP, Bull. No. 5.
- Sidle R.C. (1986) Seasonal patterns of allochthonous debris in three riparian zones of a coastal Alaska drainage. *Watershed Research Perspectives* (ed. D. L. Correll), pp. 283–304. Smithsonian Press, Washington, DC.
- Sinokrot B.A. & Stefan H.G. (1993) Stream temperature dynamics: measurements and modeling. *Water Resources Research*, 29, 2299–2312.
- Stanford J.A. & Gaufin A.R. (1974) Hyporheic communities of two Montana rivers. Science, 185, 700–702.
- Stanford J.A. & Ward J.V. (1988) The hyporheic habitat of river ecosystems. *Nature*, **335**, 64–66.

- Stanford J.A. & Ward J.V. (1993) An ecosystem perspective of alluvial rivers: connectivity and the hyporheic corridor. *Journal of the North American Benthological Society*, **12**, 48–60.
- Stanford J.A., Ward J.V., Ellis B.K. (1994) Ecology of the Alluvial Aquifers of the Flathead River, Montana. *Groundwater Ecology* (eds J. Gibert, D. L. Danielopol & J. A. Stanford), pp. 367–390. Academic Press, San Diego, CA.
- Ston L. & Ezrati S. (1996) Chaos, cycles and spatiotemporal dynamics in plant ecology. *Journal of Ecology*, 84, 279–291.
- Sullivan K.T., Lisle C.A., Dollof G.E. & Reid I.M. (1987) Stream channels: the links between forests and fishes. In: *Streamside Management: Forestry and Fishery Interactions*, (eds E. O. Salo & T. W. Cundy). University of Washington, Institute of Forest Resources, Contribution no. 57, Seattle, WA.
- Swanson T.J., Carrie T.K. & Woodmarsee R.G. (1988) Landform effects on ecosystem patterns and processes, *Bioscience*, **38**, 92–98.
- Sweeney B.W. (1993) Effects of streamside vegetation on macroinvertebrate communities of White Clay Creek in eastern North America. *Proceedings of the Academy of Natural Sciences*, **144**, 291–340.
- Tabacchi E. (1992) Variabilité des peuplements riverains de l'Adour. Influence de la dynamique fluviale à différentes échelles d'espace et de temps. PhD Thesis, U.P.S., Toulouse III, France, 227 pp.
- Tabacchi E. (1995) Structural variability and invasions of pioneer plants community in riparian habitats of the middle Adour River, *Canadian Journal of Botany*, **73**, 33– 44.
- Tabacchi E. & Planty-Tabacchi A.M. (1990) Evolution longitudinale de la végétation du corridor de l'Adour. *Botanica Pirenaico-Cantabrica*, **5**, 455–468.
- Tabacchi E., Planty-Tabacchi A.M. & Décamps O. (1990) Continuity and discontinuity of the riparian vegetation along a fluvial corridor. *Landscape Ecology*, **5**, 9–20.
- Tabacchi E., Planty-Tabacchi A.M., Salinas M.J. & Décamps H. (1996) Landscape structure and diversity in riparian plant communities. a longitudinal comparative study. *Regulated Rivers: Research and Management*, **12**, 367–390.
- Theuer F.D., Voos K.A. & Miller W.J. (1984) Instream water temperature model. USDA Fish and Wildlife Service, Cooperative Instream Flow Service Group, Instream Flow Information Paper no. 16, Fort Collins, CO, 221 pp.
- Triska F.J., Sedell J.R., Cromack K., Gregory S.V. & McCorison F.M. (1984) Nitrogen budget for a small coniferous forest stream. *Ecological Monographs*, **54**, 1–344.

- Triska F.J., Sedell J.R. & Gregory S.V. (1982) Coniferous forest streams. *Analysis of Coniferous Forest Ecosystems in the Western United States* (ed. R. L. Edmonds), pp. 292–332. US/IBP Synthesis Series 14, Dowden, Hutchinson and Ross, Stroudsburg, PA, USA,
- Van der Maarel E. (1988) Vegetation dynamics: patterns in time and space. *Vegetatio*, **77**, 7–19.
- Van Dorp D. & Kalkhoven J. (1988) Seed dispersal by fruit-eating birds. 1987 Research Institute Annual Report for Nature Management. Arnhem, Netherlands.
- Vannote R.L., Minshall G.W., Cummins K.W., Sedell J.R.
 & Cushing C.E. (1980) The river continuum concept. *Canadian Journal of Fisheries and Aquatic Conservation*, 37, 130–137.
- Ward J.V. (1989) The four-dimensional nature of lotic ecosystems. *Journal of the North American Benthological Society*, **8**, 2–8.
- Ward J.V. & Stanford J.A. (1995) Ecological connectivity in alluvial river ecosystems and its disruption by flow regulation. *Regulated Rivers, Research and Management*, 11, 105–119.
- Webster J.R. (1975) Analysis of Potassium and Calcium Dynamics in Stream Ecosystems on Three Southern Appalachian Watersheds of Contrasting Vegetation. Dissertation, University of Georgia, Athens, GA.
- Webster J.R. (1977) Large particulate organic matter processing in stream ecosystems. Watershed Research in Eastern North America (ed. D. L. Correll). Smithsonian Press, Washington, DC, pp. 505–526.
- Whittaker R.H. & Levin S.A. (1977) The role of mosaic phenomena in natural communities. *Theoretical Population Biology*, **12**, 117–139.
- Winterbourn M.J. (1976) Fluxes of litter falling into a small beech forest stream. New Zealand Journal of Marine Freshwater Research, 10, 399–416.
- Wissmar R.C. (1998) Historical framework for watershed restoration. Watershed Restoration: Principles and Practices for Aquatic and Riparian Ecosystems (eds J. E. Williams, M. P. Dombeck, W. Elmore & C. A. Wood), pp. 66–79. American Fisheries Society, Bethesda, MA.
- Wissmar R.C. & Beschta R. (in press) Restoration and the management of riparian ecosystems. *Freshwater Biology*.
- Wissmar R.C., Devol A.H., Staley J.T. & Sedell J.R. (1982) Biological responses in lakes of Mt. St. Helen's blast zone. *Science*, **216**, 178–181.
- Wissmar R.C. & Swanson J.F. (1990) landscape disturbance and lotic ecotones *Ecology and Management of Aquatic-Terrestrial Ecotones* (eds R. J. Naiman & H. Decamps), pp. 65–89. Parthenon Press, London.

(Manuscript accepted 30 July 1998)

© 1998 Blackwell Science Ltd, Freshwater Biology, 40, 497–516

⁵¹⁶ E. Tabacchi et al.